

Poulin Collection - South Shaftsbury



Looking Southbound From Route 7 Bridge 4/21/1962









Route 7 Overpass in South Shaftsbury Northbound Bridge #59B 4/21/1962



South Shaftsbury Station Site 11/12/1961



South Shaftsbury Station





Small Bridge on Spur to Concrete Plant 4/21/1962



Northbound From Route 7 Bridge - South Shaftsbury Station Site on Right 4/21/1962



South Shaftsbury Looking South at Route 7 Bridge 4/21/1962




Southbound Looking at Switch into Concrete Plant - Note Small Bridge on Spur 4/21/1962



Northbound @ South Shaftsbury 4/21/1962




Looking Southbound in South Shaftsbury 4/21/1962



South Shaftsbury Northbound MP #4 4/21/1962



Northbound - Switch into W.E. Dailey Concrete Plant 4/21/1962



Northbound out of So. Shaftsbury 4/21/1962



MP #5 Northbound 4/21/1962



First Crossing North of So. Shaftsbury Looking North 4/21/1962



At First Crossing North of South Shaftsbury 4/21/1962



Northbound 4/21/1962



East View of Dean's Crossing 4/21/1962



Dean's Crossing Southbound 2nd Crossing North of South Shaftsbury 4/21/1962



Northbound to Shaftsbury 4/21/1962



Milepost 6 Looking Southbound 4/21/1962



Northbound to Shaftsbury - Summer Home on Right 4/21/1962




Looking Southbound MP #6 on Left Distant 4/21/1962



Southbound 4/21/1962



Southbound 4/21/1962



Tool House Between MP 7 & 8 Between South Shaftsbury and Shaftsbury 4/21/1962



MP 8 on Left Looking Southbound 4/21/1962



Northbound - Shaftsbury Station in Distance 4/21/1962



Crossing South of Shaftsbury Looking East 4/21/1962



Crossing South of Shaftsbury 4/21/1962



Looking Northbound - Shaftsbury Station in Distance 4/21/1962