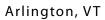


Arlington Station Northbound 7/30/1961



Arlington Station 4/29/1962







Arlington Station looking South 4/29/1962



Arlington Southbound 5/19/1962



Arlington Looking Southbound - Station on Far Right 5/6/1962



Looking Southbound into Arlington Yard 5/6/1962




Southbound onto Arlington - Switch to Mack Molding on Right 5/6/1962



Northbound out of Arlington 5/6/1962



Former O & LC Boxcar Used For Tool Storage 5/6/1962



Section House At North End of Arlington Yard 5/6/1962



Southbound Heading into Arlington @ MP #14 Former Siding on Left 5/6/1962



Milepost 14 5/19/1962



Northbound @ MP #14 5/6/9162



Southbund Looking @ Bridge #62 5/19/1962



Bridge 62 Over Battenkill River Southbound 5/6/1962



Bridge 62 Northbound 5/6/1962



Bridge #62 Over Battenkill River 5/19/1962



Road Crossing Near MP # 15 Looking West 5/19/1962



Northbound at Beginning of 4th Curve Out of Arlington 5/19/1962



Southbound @ Beginning of 4th Curve Out of Arlington 5/19/1962



Northbound 5/19/1962 near MP # 16 5/19/1962



Southbound Near MP # 16 5/19/1962



West at Road Crossing Near MP #16



Northbound Near MP16 5/19/1962



Southbound near MP #16 5/19/1962



MP 16 5/19/1962




Northbound Near MP #16 5/19/1962

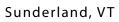


Northbound Toward Sunderland - Sunderland Overpass in Distance 5/19/1962



Southbound Near Sunderland 5/19/1962







Site of Station Just South of Highway Overpass Looking Northbound 5/19/1962



Sunderland Highway Overpass 5/19/1962



Sunderland Highway Bridge Built 1932 Looking Southbound Bridge #62A 5/19/1962



Looking Southbound From Highway Overpass Sunderland Station on Right Near Telephone Box 5/19/1962



Looking Southbound @ Sunderland 5/19/1962



Northbound From Highway Overpass Toward MP 17 on Right 5/19/1962



Milepost 17 Looking Northbound 5/19/1962



Bridge #63 Southbound Over Mill Stream Built By American Bridge Company 1903 5/19/1962




Bridge #63 Looking Northbound Between MP 17 & !8 5/14/1962



Northbound @ Bridge 64 5/19/1962



Bridge 64 Southbound 5/19/1962



Bridge 64 MP 18 5/19/1962




Northbound First Crossing North of Sunderland 5/19/962



Southbound 1st Crossing North of Sunderland 5/19/1962



Looking West @ 1st Crossing North of Sunderland 5/19/1962



1st Crossing North of Sunderland 5/191/962



Southbound 5/20/1962



Bridge #65 North of 2nd Crossing From Sunderland 5/20/1962



Bridge 65 Southbound 5/20/1962 Built by American Bridge Co. in 1903



Bridge 65 5/20/9162



Milepost 19 w/ Bridge 65 in Background 5/20/1962



Southbound w/ Bridge #65 in Background 5/20/1962



Northbound Between MP 19 & 20 5/20/1962



Northbound 5/20/1962



Southbound 5/20/1962



Northbound Between MP 19 & 20 5/20/1962




3rd Road Crossing North of Sunderland Johnson Distribution on Siding in Background 5/20/1962



3rd Crossing North of Sunderland 5/20/1962



3rd Crossing North of Sunderland 5/20/1962







Southbound Near MP #20 5/20/1962



Bridge 67 Northbound 5/20/1962



Bridge 67 Southbound 5/20/1962



Bridge 67 Looking West 5/20/1962



Northbound Near MP 21 5/20/1962



Motor Car Set Out Southbound Near MP 21 5/20/1962



MP #21 South of Manchester 5/20/1962



Northbound 5/19/1962



Southbound 5/20/1962



Northbound MP #22 on Right 5/20/1962



Northbound by MP 22 5/20/1962



Southbound 5/20/1962



Southbound 5/20/1962



Looking East @ Crossing 5/20/1962




Northbound toward Manchester 5/20/1962



Northbound 5/20/1962



Bridge 69 American Bridge Company 1903 - 5/20/1962



Bridge 69 Looking West 5/20/1962



Bridge 69 5/20/1962



Northbound Switch to Milk Plant in Distance 5/20/1962



Northbound Switch Into Bennington Cooperative Creamery 5/20/1962



Southbound Switch into Milk Plant 5/20/1962



Crossing South of Manchester 5/20/1962



Looking Northbound at Manchester Station 5/20/1962



Crossing Just South of Manchester Station Looking West 5/20/1962